## **EXHIBIT 2**

## Location Map, Aerial Photograph, General Plan and Zoning Map





Ventura County, California Resource Management Agency GIS Development & Mapping Services Map created on 10-16-2014

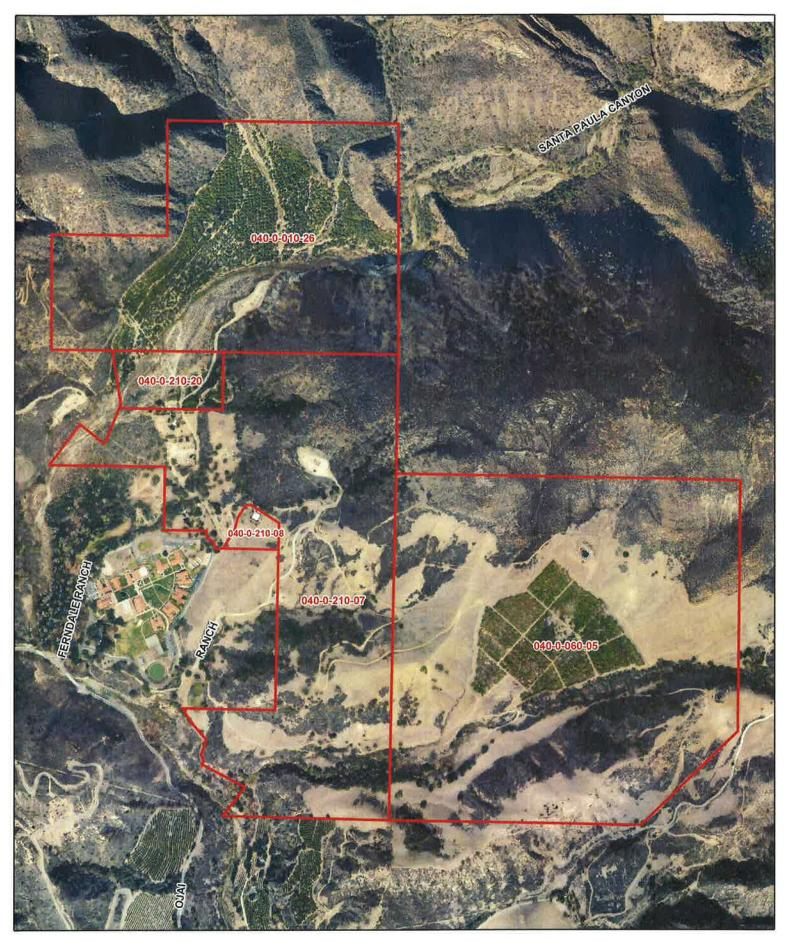


County of Ventura
Planning Director Hearing
PL13-0150
Location Map



Disclaimer: This Map was created by the Venitura County Resource Management Agency, Mapping Services - Glos which is designing Services - Glos which is designing and operated solely for the convenience of the County and refated public agencies. The County does not havarant the accuracy of repayand no decision involving a risk of according to minury should be made in relations. The county of the minury should be made in relations thereon.





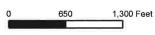


Ventura County, California Resource Management Agency GIS Development & Mapping Services Map Created on 10-16-2014 This aerial imagery is under the copyrights of Pictometry Source: Pictometry, Jan, 2014



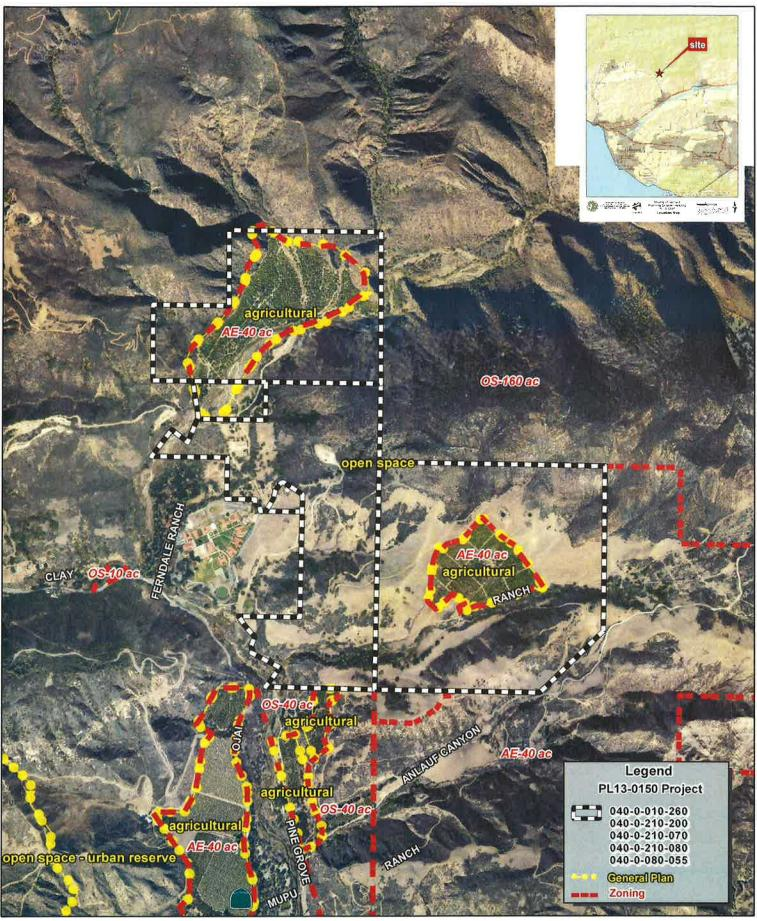
County of Ventura
Planning Director Hearing
PL13-0150

**Aerial Photography** 



Declaimer: This Map was created by the Ventura County? Resource Menagement Agency. Mapping Services—GIS which is designed and operated solely for the correctment of the County and related public agenties. The County does not warrant the accuracy of this impand no decision involving a risk of economic loss or physical injury should be made in relatione thereon.



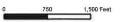








County of Ventura
Planning Director Hearing
PL13-0150
General Plan & Zoning Map



Disclaimer: This Map was created by the Ventura County Resourc Management Agency, Mapping Services – GIS which is destigned and operated solely for the convenience of the County and related public agencies. The County does not warrant the accuracy of the mapand no decision involving a risk of accommic loss or physical

